The Role of Argo in Seasonal Forecasts

Magdalena A. Balmaseda ECMWF (UK)

Overview

• Why do we want forecast at seasonal time scales?

Societal applications

- End To End Seasonal Forecasting Systems
 - Role of ocean observations.
- Initialization
 - Achievements and challenges
 - Temperature, Salinity and bias corrections
- Calibration and skill assessment
 - > providing meaningful forecasts from the numerical output.
- Recommendations

- There is a clear demand for reliable seasonal forecasts:
 - Forecasts of anomalous rainfall and temperature at 3-6 months ahead
- For a range of societal, governmental, economic applications:
 - > Agriculture
 - ➤ Heath (malaria, dengue,...)
 - Energy management
 - Markets, insurance
 - Water resource management,
- Huge progress in the last decade:
 - Operational seasonal forecasts in several centres
 - Pilot/Research progress for demonstrating applicability (DEMETER, IRI, EUROBRISA,...)
 - Build-up of community infrastructure (at WMO level)

The basis for extended range forecasts

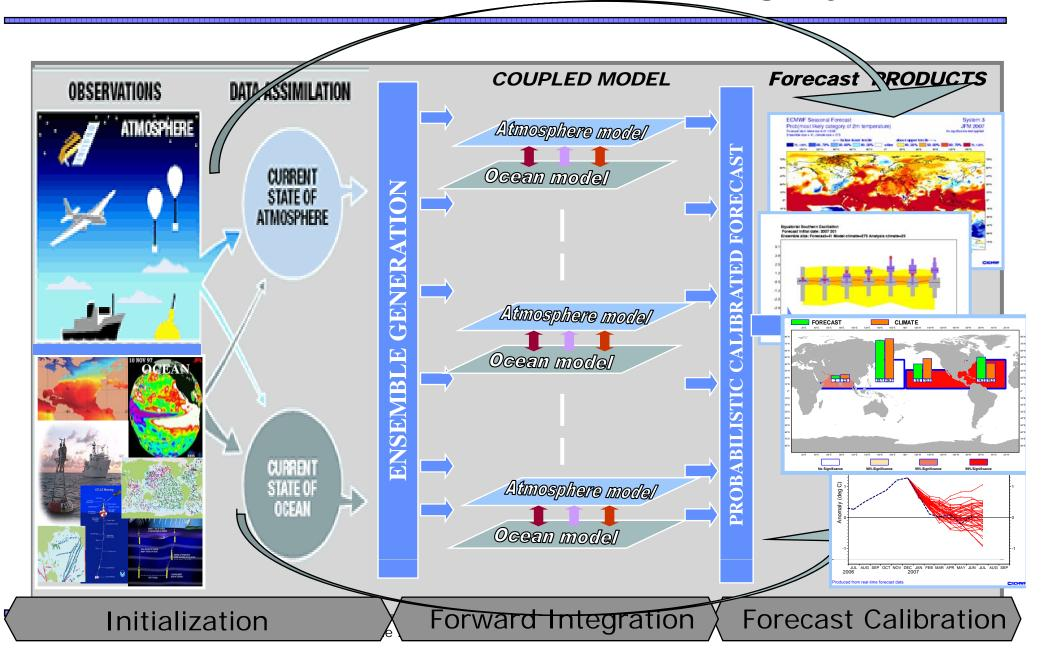
•Forcing by boundary conditions changes the atmospheric circulation, modifying the large scale patterns of temperature and rainfall, so that the probability of occurrence of certain events deviates significantly from climatology.

- Important to bear in mind the probabilistic nature of climate forecasts
- How long in advance?: from seasons to decades
- The possibility of seasonal forecasting has clearly been demonstrated
- Decadal forecasting activities are now starting.

•The boundary conditions have longer memory, thus contributing to the predictability. Important boundary forcing:

- SST: ENSO, Indian Ocean Dipole, Atlantic SST
- Land: snow depth, soil moisture
- Atmospheric composition: green house gases, aerosols,...
- ➤ Ice?

End-To-End Seasonal forecasting System

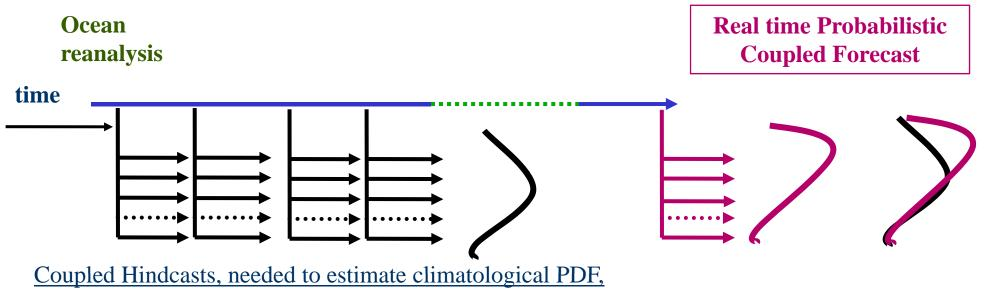


Importance of Initialization

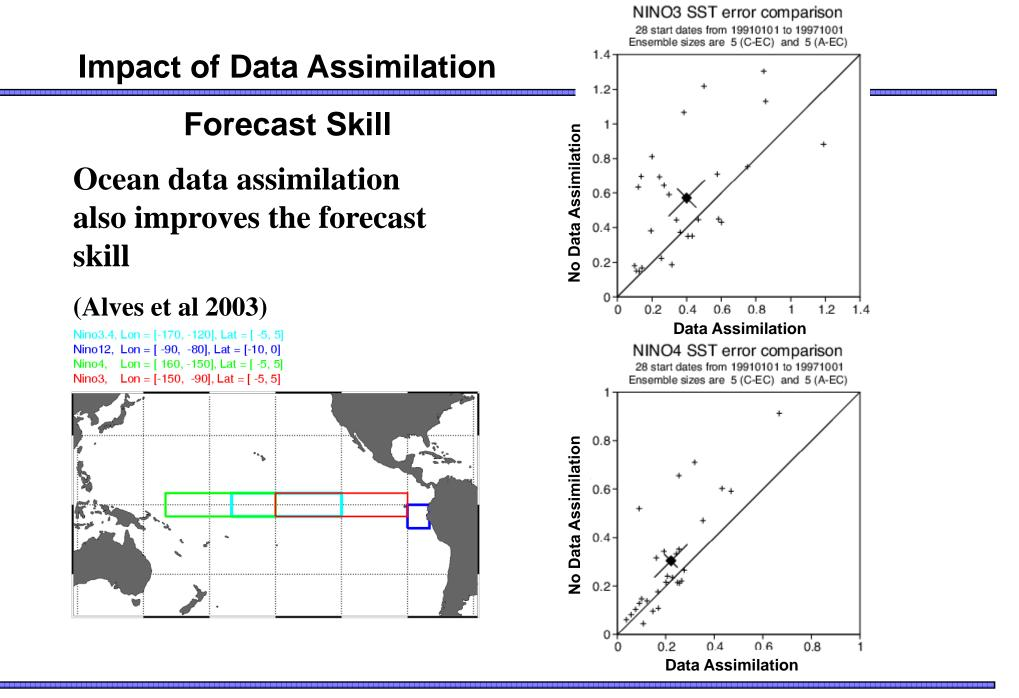
- Atmospheric point of view: Boundary condition problem
 - Forcing by lower boundary conditions changes the PDF of the atmospheric attractor

"Loaded dice"

- Oceanic point of view: Initial value problem
 - > Prediction of <u>tropical</u> SST: need to initialize the ocean subsurface.
 - o Emphasis on the thermal structure of the upper ocean
 - o Predictability is due to higher heat capacity and predictable dynamics
 - > A simple way: ocean model + surface fluxes.
 - o But uncertainty in the fluxes is too large to constrain the solution.
 - > Alternative : ocean model + surface fluxes + ocean observations
 - o Using a data assimilation system.
 - o The challenge is to initialize the thermal structure
 - without disrupting the dynamical balances (wave propagation is important)
 - While preserving the water-mass characteristics

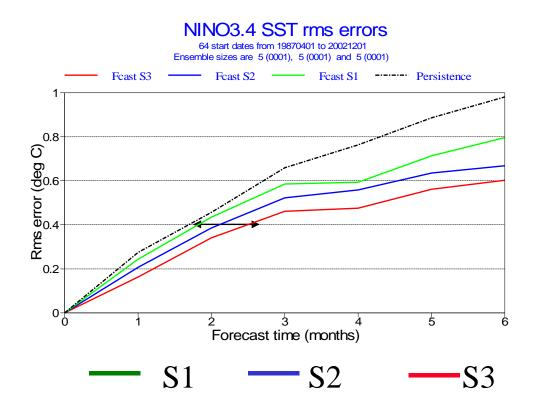


require a historical ocean reanalysis



EuroArgo 2010, Paris 17-18 June 2010

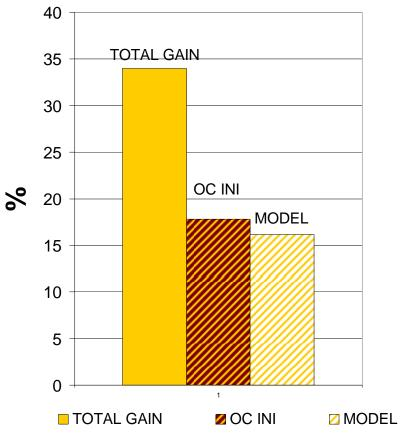
A decade of progress on ENSO prediction



•Steady progress: ~1 month/decade skill gain

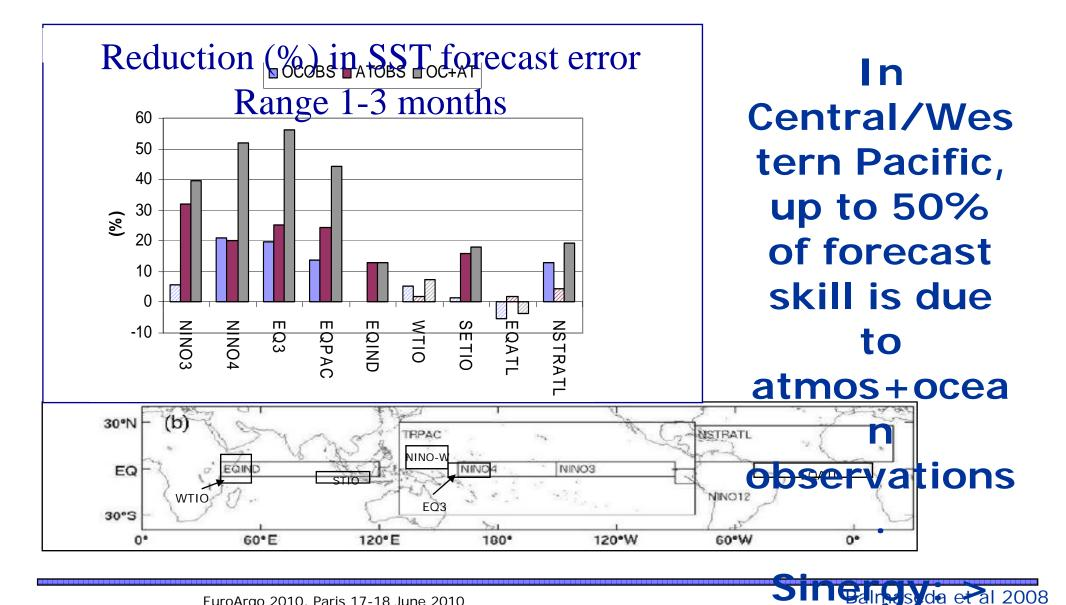
•How much is due to the initialization, how much to model development?

Relative Reduction in SST Forecast Error ECMWF Seasonal Forecasting Systems



Half of the gain on forecast skill is due to improved ocean initialization

Impact on forecast skill (ECMWF-S3)

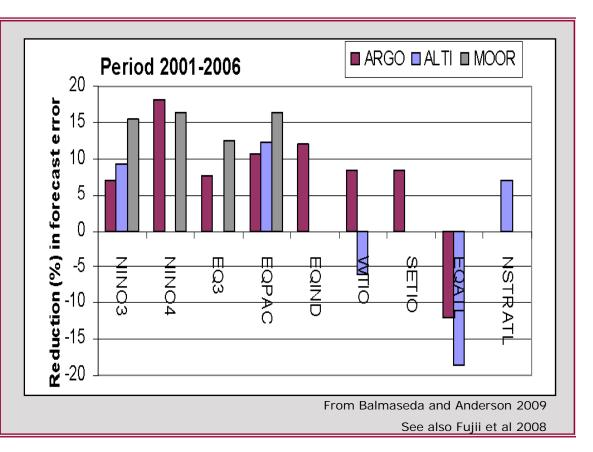


EuroArgo 2010, Paris 17-18 June 2010

Assessing the Ocean Observing System

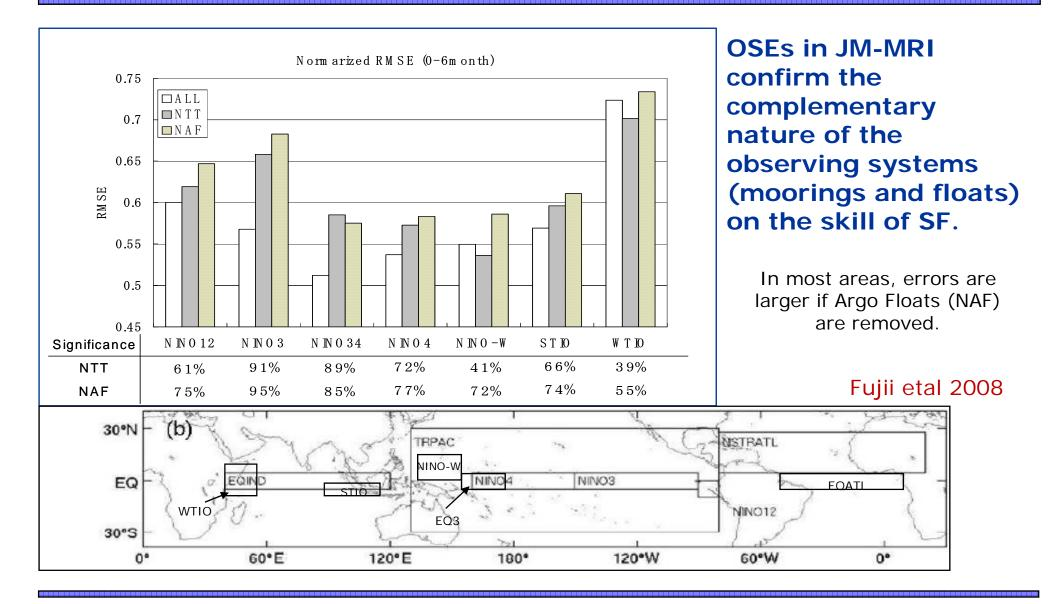
1. No observing system is redundant

- Example: the Pacific, where Argo, moorings and altimeter still complement.
- 2. The altimeter is the only OS contributing to the North Subtropical Atlantic. Argo is the only OS contributing the skill on the Indian Ocean.
- 3. There are obvious problems in the Eq Atlantic: model error, assimilation, and possibly insufficient observing system



- The assessment depends on the quality of the coupled model
 - Sign of progress: a decade ago the OSES with Seasonal Forecasts were not considered a useful evaluation tool.
- Long records are needed for results to be significant:
 - Any observing system needs to stay in place for a long time before any assessment is possible.
- So far impact on forecasts of SST only. Impact on atmospheric variables next

Impact of Different Ocean Observations JMA-MRI



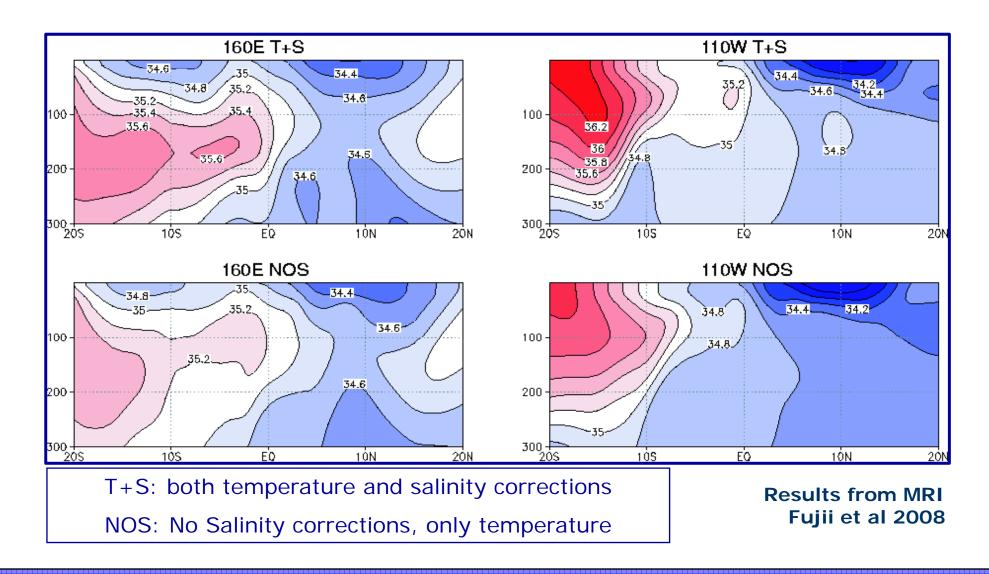
•Direct correction of temperature profiles, correcting the model mean state and variability

- •Salinity data:
 - •To represent the water mass properties (stability and pressure gradients)
 - Barrier layer (see next examples, from Fujii et al 2008)

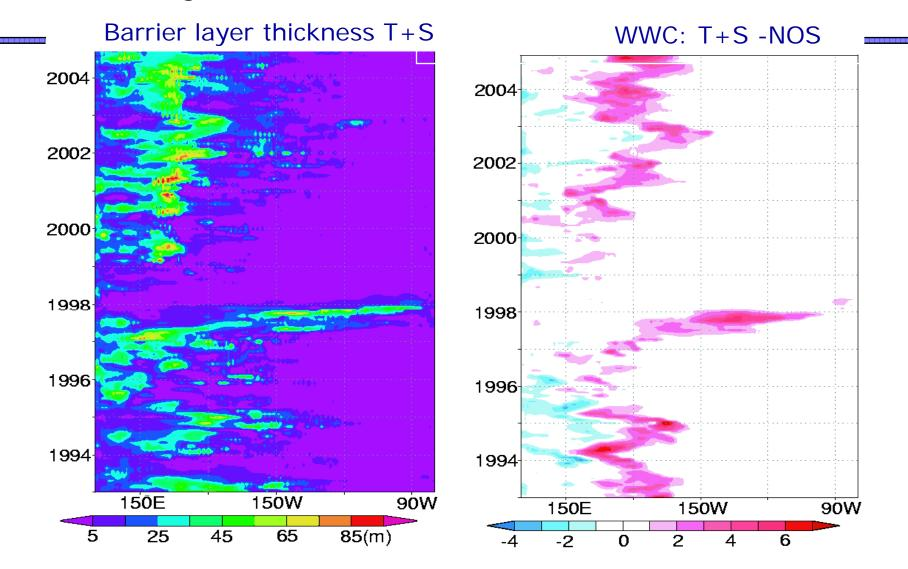
•Data can be also used retrospectively to estimate bias correction terms

- •To mitigate the detrimental effect of changes in the observing system
- •Example: the next ECMWF system will use Argo information to correct model bias prior to Argo.

Importance of Salinity

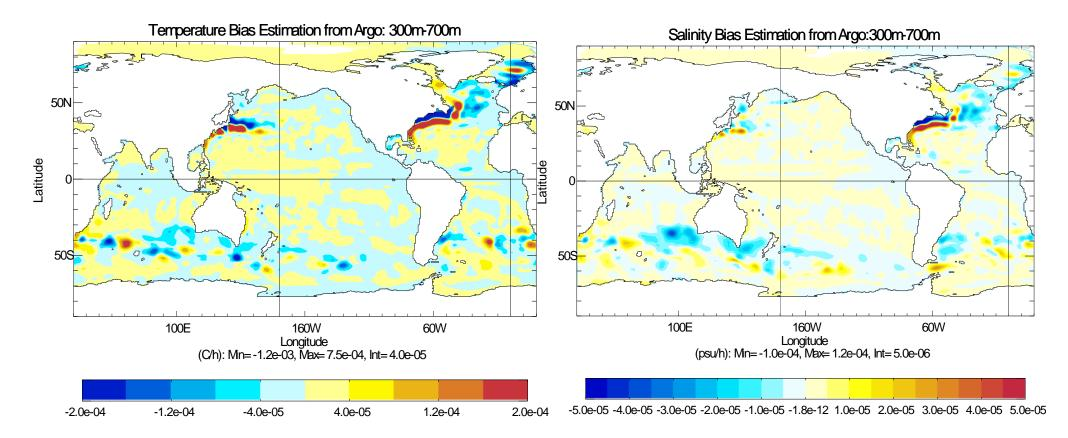


barrier layer and warm water content



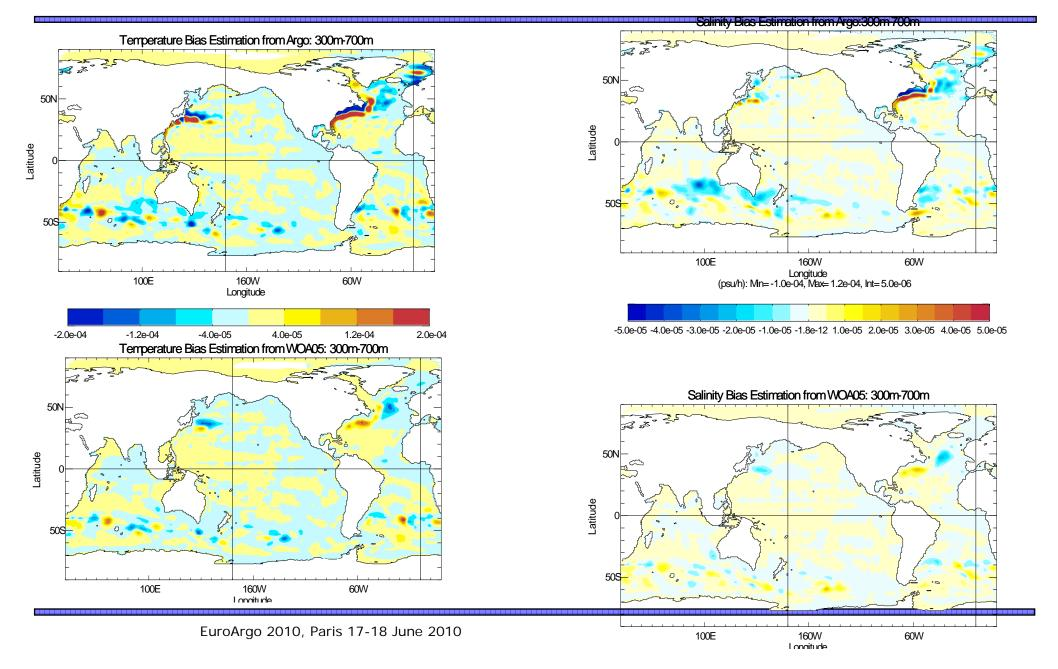
The WWC, function of the barrier layer thickness, plays an important role on ENSO

Estimating Bias Correction From Argo



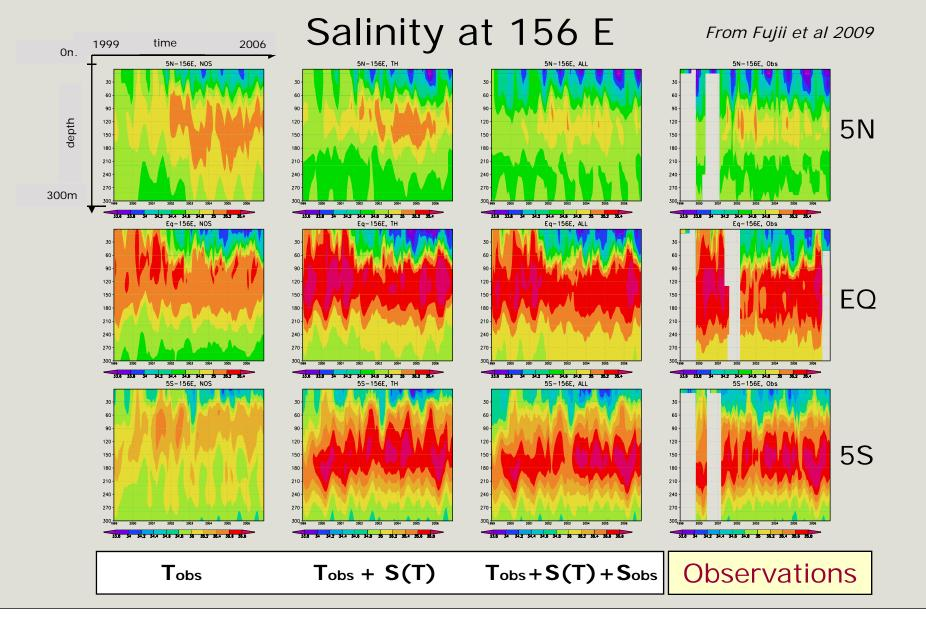
In the next ECMWF system, a seasonal dependent bias correction (from Argo) is applied during the data assimilation process in the production of long climate reanalysis (1957 to present)

Estimating Bias Correction From Argo

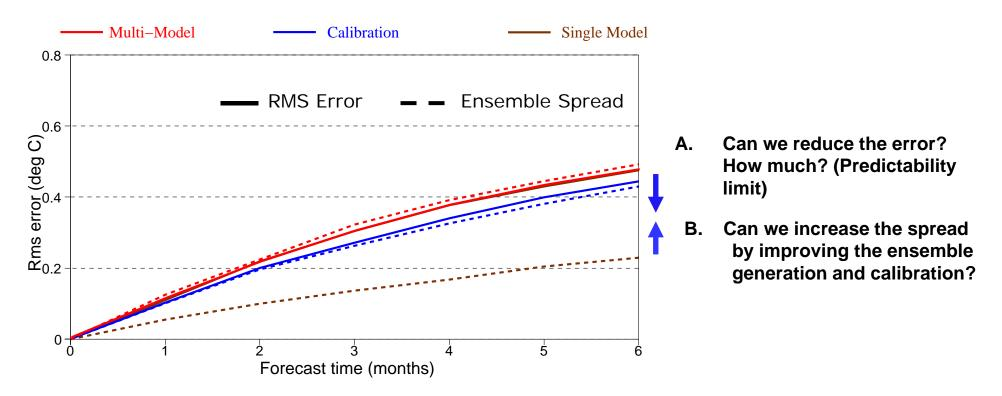


Ocean Observations & Assimilation Development

• [Importance of] Multivariate relationships. Example: (T & S)



Forecast Systems are generally not reliable (RMS > Spread)

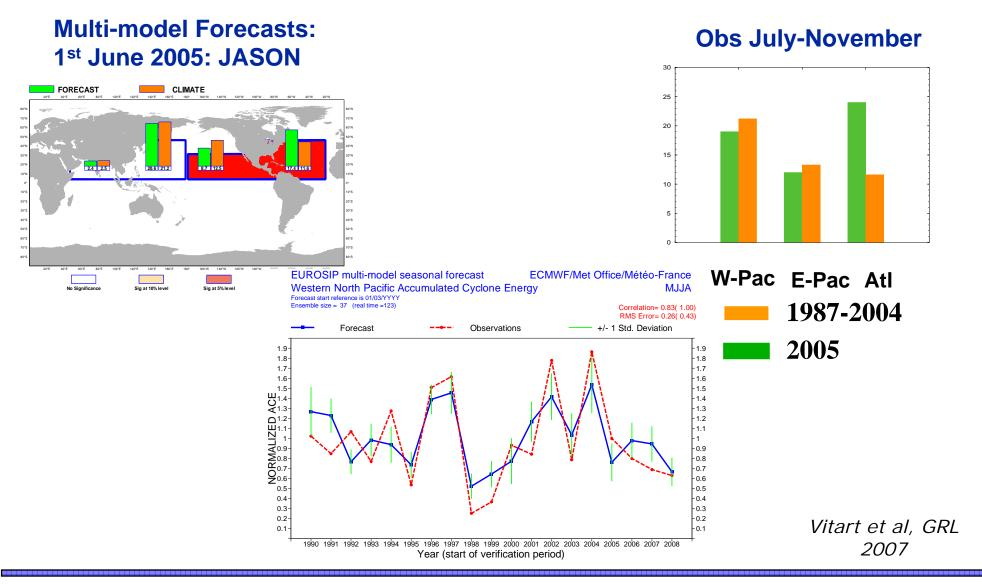


Calibration and multi-model can increase the skill and reliability of forecasts.

In a general case, even the multi-model needs calibration.

Long records are essential for robust calibration and downscaling

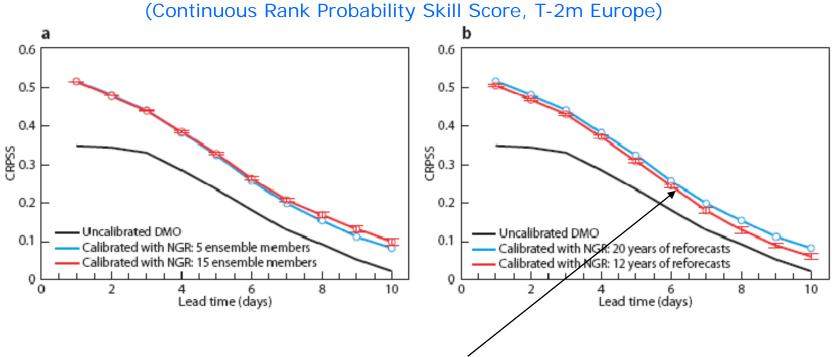
Multi-Model Seasonal forecasts of Tropical Cyclones



What is the value of a long historical record?

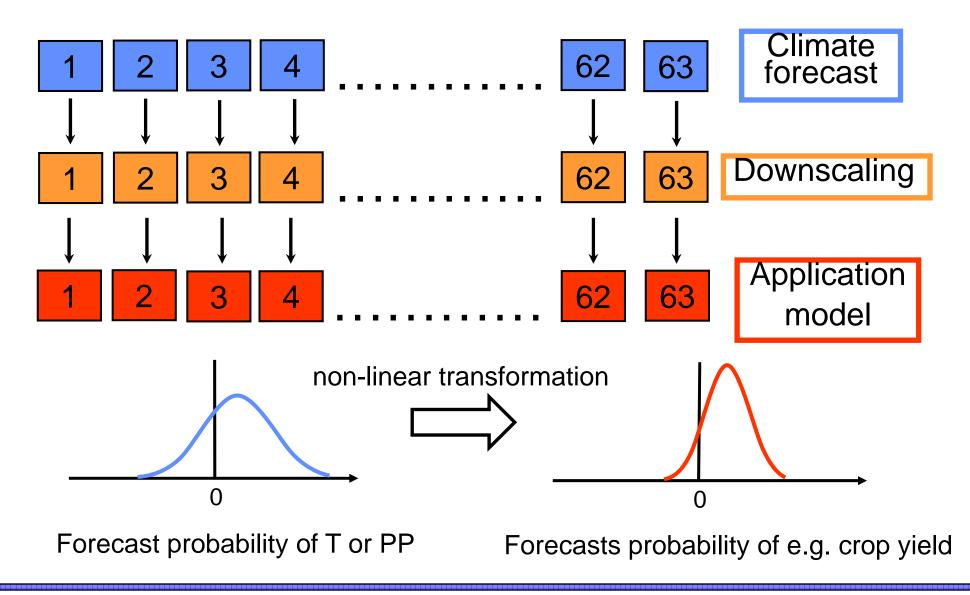
Example from the Medium Range Weather Forecasts (TIGGI)

Impact of Increased ensemble size versus longer calibration period

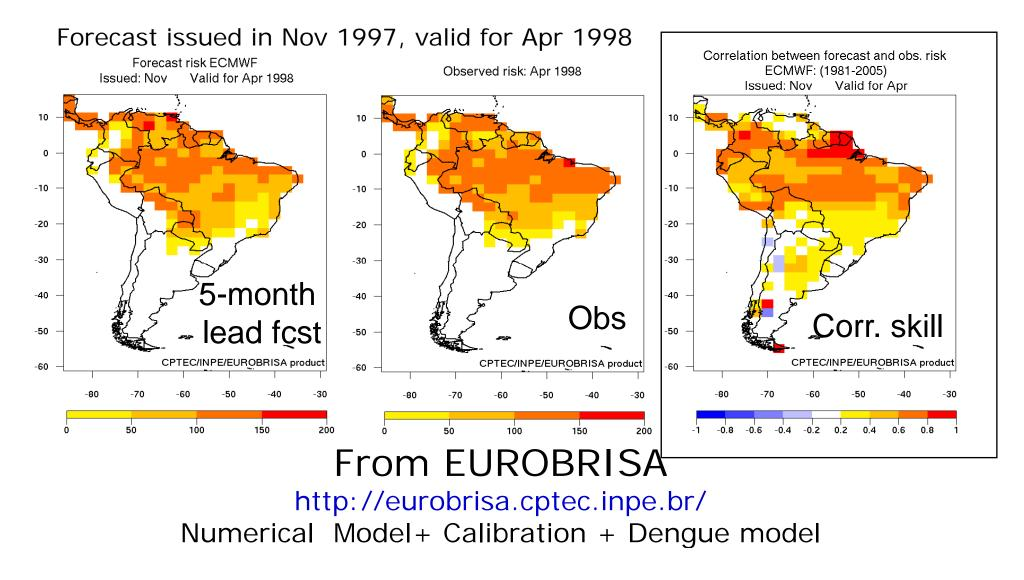


A longer calibration period has larger impact than increasing the ensemble size. From Hagerdorn 2008

Predicting for users: end-to-end



Prediction of Dengue Risk transmission: 5 month lead time



- The positive contribution of Argo to the skill of seasonal forecasts has been clearly demonstrated.
- The full potential of Argo data has not been fully exploited yet
 - Better models and better data assimilation methods.
 - More work on the impact of Argo on atmospheric variables is needed
 - The record is not long enough yet
- Long and consistent observational records are needed for calibration of forecast products useful for society. The longer the record, the better the calibration.

Sustainability of the current observing systems is paramount to continue progress on seasonal prediction

THE END

EuroArgo 2010, Paris 17-18 June 2010